

GEOCHRONOMETRIA 44 (2017): 30–39 DOI 10.1515/geochr-2015–0047

Available online at http://www.degruyter.com/view/j/geochr



Conference Proceedings of the 12th International Conference "Methods of Absolute Chronology" May 11-13th, 2016, Gliwice-Paniówki, Poland

CHRONOLOGY OF MULTICULTURAL SITE SOWINKI IN GREATER POLAND

DANUTA MICHALSKA¹ and ANDRZEJ KRZYSZOWSKI²

¹Institute of Geology, Adam Mickiewicz University, ul. Bogumiła Krygowskiego 12, 60–680 Poznań, Poland ²Poznań Archaeological Museum, ul. Wodna 27, 61–781 Poznań, Poland

Received 30 June 2016

Accepted 24 November 2016

Abstract: Sowinki is a village located 35 km south of Poznań, where archaeological research has revealed the remains of settlement from different archaeological periods, ranging from the Mesolithic (ca. six thousand years BC) to the Late Medieval period (ca. 15th century AD). This area, therefore, provides a record of the history of Greater Poland (Poznań) region, tracing back to about seven and a half thousand years ago. Samples of bones and wood were collected from different features, including mostly cellar pits, refuse pits and grave pits. Eight of the samples, all collected from grave pits, were selected for radiocarbon dating. The obtained ¹⁴C measurements have confirmed previous findings concerning different cultures registered in the studied area, and additionally, they have helped to clarify chronology of the early medieval cemetery. The presented results are the first isotopic measurements taken for the site of Sowinki. Previously, chronological frameworks of this site were determined on the basis of relative chronology, according to stratigraphy of sediments, examination of metal finds, pottery and flint objects. The deposition depth of the analysed charcoals did not exceed 100 cm below ground level. According to the analysis, all the samples date to the time of the early Piasts' dynasty. The obtained data have allowed for defining two chronological phases of the early medieval cemetery. This is an important archaeological site both in terms of its spread and the long time of existence. In addition, it provides a valuable background for the study on the emergence of early medieval elites and the formation of the Polish "early feudal" state.

Keywords: ¹⁴C dating of chamber grave, multicultural site Sowinki, from Mesolithic to Medieval in Greater Poland, archaeological cultures chronology of Greater Poland, Early Medieval cemetery.

1. INTRODUCTION

Archaeological site Sowinki no. 23A is located in Greater Poland province (województwo wielkopolskie), about 35 km south-east of Poznań. It is situated on a vast, sandy headland at the edge of the Warta river valley flu-

Corresponding author: D. Michalska e-mail: danamich@amu.edu.pl

vial terrace. The entire site was excavated in the years 1989–1991, in connection with a planned construction of a water treatment plant for the city of Poznań. Sowinki site no. 23A is a multicultural site (Krzyszowski, 1992, 1995, 1997, 2014), with the remains of occupation ranging chronologically from the Mesolithic to the Medieval period (Fig. 1). The examined area provides a record of the history of Greater Poland (Poznań) region tracing back to about seven and a half thousand years ago.

The above necropolis is the most important discovery at the site of Sowinki due to the scope of excavations

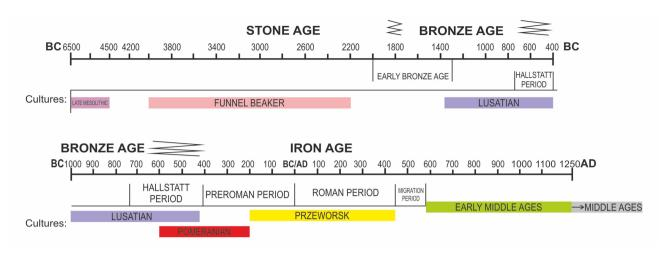


Fig. 1. Chart demonstrating the chronological scope of archaeological cultures identified in Sowinki.

allowing for the exploration of its entire area, a long period of use, dating — which is worth emphasizing — to the beginnings of the Poland's state, as well as the scarcity of other skeletal cemeteries from the time of the early Piasts' dynasty. Also, findings concerning the site provide a valuable background for the study on the emergence of the early medieval culture of elites. Notably, some of the artefacts unearthed at Sowinki have analogies with Scandinavian finds of the Middle and Late Viking periods.

2. ARCHAEOLOGICAL BACKGROUND

Sowinki site no. 23A is a multicultural site. The excavations covered an area of about 1.5 ha and revealed altogether 580 features representing 7 chronological-cultural horizons, which include:

- 1) a campsite dating to the Late Mesolithic period (about 6–5 thousand years BC) the remains of the "younger" settlement involved over a dozen flint items, including microlithic cores, truncated blades, scrapers, as well as blades and flakes (Fig. 2);
- 2) a settlement site attributed to the communities of the Funnel Beaker culture dating to the Neolithic period (so called Wiórecka phase, about 3.5–3 thousand years BC) distinguished on the basis of several dozen pottery fragments of, among others, the Funnel Beaker culture. No features were recorded at this site; however, they had probably been destroyed by more numerous "younger" remains of the communities of the Lusatian culture, Pomeranian culture and early medieval occupation;
- 3) a settlement attributed to the communities of the Lusatian culture dating to the Hallstatt period HaCD (about 700-450 BC) — the finds included 383 features and several hundred pottery fragments, testifying the existence of a vast settlement with several dwellings, outbuildings and production facilities;

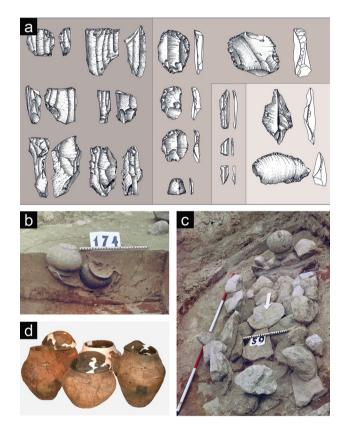


Fig. 2. Artefacts from the oldest cultural horizons in Sowinki; a) Mesolithic flint artefacts; from the left: cores, scrapers, truncated blades and retouched flakes (on the right); b) profile of a cloche type cremation grave (no. 174) of the Pomeranian culture; c) grave no. 59 of the Pomeranian culture; d) reconstructed vessels-cinerary urns from a cist grave no. 59.

nearly all the boundaries of this settlement were registered during the research, except for its north-eastern periphery;

- 4) a cremation cemetery attributed to the communities of the Pomeranian culture dating to the Roman Influence period (about 400–300 BC) the research revealed 43 burials of this cultural unit (heavily destroyed) comprising altogether the remains of 55 people. They were deposited in a central part of the site located on an elevation. The most outstanding of various grave types recorded at this cemetery were two cist graves; one of them, intact, comprised stone constructions containing 13 cinerary urns with human remains; possibly this was a family burial (Fig. 2);
- 5) a settlement site attributed to the Przeworsk culture dating to the Pre-Roman period LtC (about 200–100 BC) — registered finds comprised two features (pits) and several pottery fragments, which belonged to the south-western periphery of a settlement of the same cultural unit, situated at a neighbouring site of Sowinki 23B;
- 6) a skeletal cemetery dating to the Early Medieval period (from the second half of the 10th cent. to the first half of the 12th cent.) unearthed features involved 150 graves containing altogether 158 burials (Figs. 3, 4, 5), 82 of which comprised 250 so called selected artefacts. The most numerous among these finds were everyday utensils (134 items): knives with

- leather sheaths, whetstones, firesteels, scissors, awls, pottery vessels, stave buckets, fishing spears, fishing hooks, as well as objects of special character, such as balance scales, weights, metal fittings and nails, coins (Figs. 4, 5). Other artefacts deposited in graves included dress elements and ornaments (90 items): temple rings, glass and amber beads, semi-precious stone beads, rings, pendants, belt buckles. Finally, the examined burials contained elements of military equipment (altogether 6 items): spear heads, arrow heads, battle axes, spurs and spur straps.
- a settlement trace dating to the Late Medieval period (14th-15th cent.AD) — a single feature (pit) containing an iron artefact and several wheel-thrown pottery fragments;

Detailed analyses and ¹⁴C measurement were provided for samples from the skeletal cemetery dating to the Early Medieval period (**Fig. 3**). The analysis of grave furnishings has indicated social differentiation within the community. Four graves, outstanding in terms of equipment, have been identified as burials of a privileged group (chamber graves no. 148 and 151; and graves no. 61 and 70), (**Figs. 4, 5**).

Previously, chronological frameworks of the Sowinki site were determined on the basis of relative chronology,

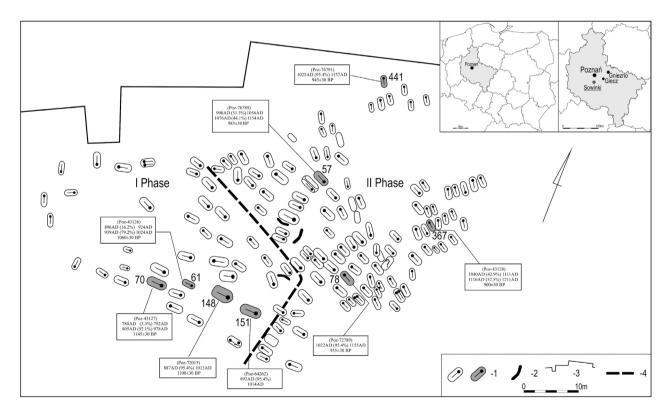


Fig. 3. Plan view of skeletal cemetery from the Early Medieval period, with division into phases and radiocarbon dates for 8 burials; 1 — the graves containing radiocarbon dated samples; 2 — ditches surrounding graves; 3 — northern boundary of the excavation; 4 — probable boundary of chronological phases of the cemetery.

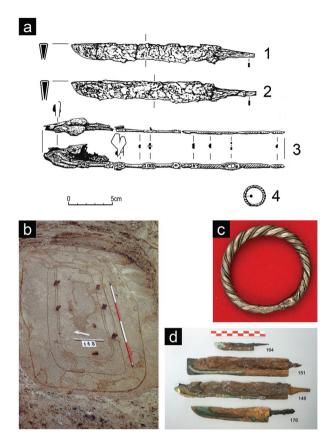


Fig. 4. Early Medieval period; a) furnishings of chamber grave no.148: 1–2: knives in lather sheaths; 3: fittings of knives' sheath; 4: ring; b) plan view of a chamber grave no.148, with the remains of iron; c) silver ring from a chamber grave no.148; d) iron knives in leather sheaths, with bronze decorative fittings from different graves, from the top to the bottom: grave no. 164, grave no. 151, grave no. 148 and grave no. 176.

according to stratigraphy of sediments, examination of metal finds, pottery and flint objects. These studies revealed that the cemetery at Sowinki had been used in the period between the second half of the 10th cent. and the first half of the 12th cent. The above archaeological findings have been verified through radiocarbon dating of the material collected from several graves (**Fig. 3**). The archaeological site at Sowinki is compatible in terms of chronology and the equipment of the most important graves with other early medieval cemeteries located in the area of Poland (Błaszczyk and Stępniewska, 2016; Buko and Kara, 2014; Bojarski *et al.*, 2010, 2016; Buko *et al.*, 2013; Grygiel, 2014; Janowski, 2011a, 2011b; Ratajczyk, 2013; Sikora, 2013, 2015; Wrzesiński, 2010; Wrzesińska and Wrzesiński, 2016).

3. MATERIALS AND METHODS

Samples of wood and bones representing various periods were collected from different features, including



Fig. 5. Early Medieval findings in Sowinki; a) bronze balance scales from a merchant's grave no. 70; b) a set of weights from a merchant's grave no. 70, A — lead weights, B — probable stone weight uses for tarring, C — iron weights coated with bronze; c) reconstructed stave bucket from a chamber grave no. 151; d) silver coin (minted in Saxony in the years 1020–1040) from grave no. 164; e) beads made of semi-precious Stones (carnelian or rock crystal) from the grave no. 30.

mostly cellar pits, refuse pits and grave pits. The deposition depth of the analysed samples did not exceed 100 cm below ground level. Radiocarbon dating was carried out so far on 8 samples, all of which were acquired from grave pits of the skeletal cemetery dating to the Early Medieval period (Figs. 4, 5, Table 1).

Dating of wood fragment and bones was carried out in Poznan Radiocarbon Laboratory. Charcoal samples were prepared by the AAA method (Acid – Alkali – Acid) to remove any impurities, first carbonate (treated with a hydrochloric acid solution), than the organic pollutants, humic acids (treated with a solution of sodium hydroxide) and at the end to remove an atmospheric carbon (CO₂), which could be absorbed by the samples during preparation (treated with hydrochloric acid again). Each time, the samples were bathed in deionised water to restore the neutral pH. Next step after the initial preparation involves combustion of the samples, processing of the CO₂ to obtain a graphite and compression in a special holder to form a disc ready for AMS measurement.

In case of bones, collagen extraction procedure was applied (Longin, 1971; Stafford *et al.*, 1987) with further modifications of basic treatment (Arslanov and Svezhentsev, 1993; Piotrowska and Goslar, 2002). Before

extraction protocol, degree of collagen degradation is checked by measuring content of nitrogen and carbon in analysed bone (**Table 2**). The interval of acceptance for C/N atomic ratio is between 2.9 and 3.5 (van Klinken, 1999). Samples with higher ratios may have been contaminated with exogenous carbon and bones with lower

ratios were prone to degradation. After analysis of the percent carbon content and C:N atomic ratio in bones, routine bone pretreatment procedure in the Poznań Radiocarbon Laboratory was applied (Brock *et al.*, 2010; Brown *et al.*, 1988, Poznan Radiocarbon Laboratory, 2016; Ambrose, 1990).

Table 1. Samples from Sowinki, location and features characteristics.

Sample name	Material	Feature no.	Feature type	Archaeological artefacts from feature
SOWI/ob70/1/1989	Birch (<i>Betula</i> sp.)	70	skeletal burial	38 artefacts: 3 iron knives, wooden bucket, 2 whetstones, belt buckle, iron scissors, folding weighing machine, 18 weights, 6 fishing hooks, 2 awls
SOWI/ob61/1/1989	Human bone (iuvenis)*	61	skeletal burial	1 iron knife, 1 pottery vessel
S 23A L4/2014	Human bone (iuvenis)	151	skeletal burial	8 artefacts: 2 iron knives, ornamented wooden bucket, whetstone, spear head, 2 spurs, spur buckle, awl
Sowinki 23A	Human bone (iuvenis)	148	skeletal burial	30 artefacts: 2 iron knives, wooden bucket, whetstone, arabic silver dirham (from the years 950-976), silver ring, coffin fittings
Sowinki 23A/78	Human bone (<i>M-adultus</i>)	78	skeletal burial	-
Sowinki, 23A gr 57	Human bone (<i>M?-adultus</i>)	57	skeletal burial	1 iron knife,
SOWI/ob367/1/1989	Human bone (K-adultus)	367	skeletal burial	1 iron knife, 2 temple rings
Sowinki, 23A gr 441	Human bone (<i>M-adultus</i>)	441	skeletal burial	-

Table 2. Results of ¹⁴C dating; M — material, W — wood, N, C — nitrogen and carbon percentage, given for bone samples; Lab code: Poz — sample dated with the AMS technique in the Poznan Radiocarbon Laboratory; calibration with OxCal v4.2.4 (Bronk Ramsey et al., 2013) and IntCal13 atmospheric curve (Reimer et al., 2013).

Sample Name	M	Lab. no.	¹⁴ C Age (BP)	Cal. Age (68.2% conf. intervals) (calAD)	Cal. Age (95.4% conf. intervals) (calAD)
SOWI/ob70/1/1989	W	Poz-43127	1145 ± 30	775(4.5%)790 870(63.7%)970	775(95.4%)975
SOWI/ob61/1/1989	1.9% N 6.2% C	Poz-43126	1060 ± 30	965(68.2%)1020	895(14.4%)925 940(81.0%)1025
S 23A L4/2014	1.5% N 4.9% C 8.4% coll	Poz-64262	1090 ± 30	899(24.2%)924 945(44.0%)990	892(95.4%)1014
Sowinki 23A	1.4% N 4.8% C 9.0% coll	Poz-72015	1100 ± 30	895(27.8%)925 940(40.4%)985	885(95.4%)1015
Sowinki 23A/78	1.4% N 3.8% C 12% coll	Poz-72789	955 ± 30	1025(20.5%)1050 1080(36.0%)1125 1135(11.8%)1155	1020(95.4%)1155
Sowinki. 23A gr 57	0.8% N 3.1% C 8.7% coll	Poz-76789	985 ± 30	1015(39.6%)1050 1090(23.7%)1125 1140(5.0%)1150	990(51.3%)1060 1075(44.1%)1155
SOWI/ob367/1/1989	2.1% N 6.5% C	Poz-43128	900 ± 30	1045(33.0%)1095 1120(11.8%)1140 1145(23.5%)1185	1035(95.4%)1210
Sowinki. 23A gr 441	1.3% N 3.7% C 1.8% coll	Poz-76791	945 ± 30	1030(15.4%)1055 1080(52.8%)1155	1025(95.4%)1160

4. RESULTS AND DISCUSSION

Bone, wood and charcoal samples provided eight dates, which confirmed previous findings concerning different cultures registered in the studied area, and, additionally, they have helped to clarify the chronology of the early medieval cemetery. The demonstrated results are the first isotopic measurements taken for the site of Sowinki. The obtained data have allowed for defining two chronological phases of the early medieval cemetery (Fig. 6). The older one (phase I) covered the centralwestern part of the necropolis, and it dates to the period between 10/11th century and a half of the 11th century. This zone consisted only of graves arranged in several roughly parallel plots, without characteristic strictly organized rows, which, in turn, dominated in chronologically "younger" (phase II) south-eastern part of the cemetery dating to the period between the second half of the 11th cent. AD and the first half of the 12th cent. AD. The boundaries of phases were determined on the basis of relative chronology of artefacts, radiocarbon measurements and the dating of coins (Krzyszowski, 1995, 1997; Krzyszowski and Suchodolski, in press) in correlation with the layout and equipment of graves (Fig. 6).

Radiocarbon dating results of samples from Sowinki, together with probability for 68 and 95% are presented in **Table 1**. The distribution of the probability density function of the calendar age for selected samples were obtained using the OxCal v4.2.4 (Bronk Ramsey, 2013) and IntCal13 atmospheric curve (Reimer *et al.*, 2013). The distributions are presented in **Fig. 6**, and also in numerical form in **Table 2**.

Radiocarbon dating results and some of the finds unearthed at Sowinki reveal the direction of cultural links between the early medieval Greater Poland and other regions. They include a merchant balance scales with a set of weights (from grave no. 70), identified as an import from the western European-Scandinavian cultural circle (Fig. 5). Its attribution derives not only from typological correlations, which point towards western European circle, but also from the study of spatial distribution of similar items in the provinces closest to Greater Poland and in the Elbe region. According to the analysis, the merchant's equipment from Sowinki comprising balance scales and weights (with silver deposits), which can be dated to the period between the second half of the 10th cent. and the first half of the 11th cent., was not an uncommon type of find in the area of important trade routes. Such items dating to the corresponding period were found also in Gniezno, Giecz and Poznań, which clearly demonstrate their concentration in Greater Poland, the region that played a key political role in the early Polish state. The area in question was intersected by a network of trade roads, both local (functioning within the province), and far-reaching ones (linking western European states with eastern Europe and Bohemia). Crossing these routes merchants (and probably also craftsmen) met mostly in

early urban centres, and, while on the way, they traded their goods also in the hinterland. Sowinki was probably such a stage post and possibly a crossing point on an early trade map leading from Poznań to the south along the Warta River. Other finds from Sowinki identified as probable imports include knives made according to the Viking technology, i.e. through welding a wrought iron core with steel plates on either side (so called "sandwich"), which has been revealed through metallographic analysis (Fig. 4).

Comparing the cemetery at Sowinki with other early medieval burial grounds containing elite chamber graves with "Rus-Scandinavian" elements in equipment one can clearly identify chronological correlation between them (Fig. 7). This comparison shows that the oldest chamber graves from Sowinki (no. 148 and 151) date from the same time horizon as their counterparts from the cemeteries at Pień (Drozd *et al.*, 2009; Janowski, 2013, 2015), Bodzia (Buko and Kara, 2014; Buko *et al.*, 2013; Kara, 2013; Müller-Wille 2015) and Ciepłe (Ratajczyk, 2013) — in the Kuyavian-Pomeranian land; Kałdus in Chełmno land (Bojarski *et al.*, 2010, 2016); Lutomiersk in Łódź province (Grygiel, 2014), and Dziekanowice in Greater Poland (Wrzesiński, 2010; Wrzesińska and Wrzesiński, 2016).

5. CONCLUSION

On the basis of the historical material it has been determined that the cemetery in Sowinki was used from the second half of the 10th century up to the first half of the 12th century. The findings basing on the relative chronology have been verified through radiocarbon dating performed in Poznan Radiocarbon Laboratory for samples taken from eight graves, and through the dating of silver coins (Krzyszowski and Suchodolski, in press). The outcome data allowed for distinction of two chronological phases of the cemetery (Fig. 3). First, chronologically older phase (phase I), is situated in central-western part of the cemetery and dated to the period between $10^{th}/11^{th}$ century and the first half of the 11th century. The chronologically younger phase (phase II) is situated in the southeastern part and is dated to the period from the second half of the 11th century up to the first half of the 12th century. In the older area (phase I) only graves formed into a few much about parallel strings have been noted, with no characteristic row layout, which dominates the "younger" phase (phase II).

An important matter was to obtain ¹⁴C dates especially from two graves: number 148 and 151 (from phase I), (Krzyszowski and Błaszczyk, 2016). They are the scarce examples of early medieval chamber graves on Polish lands, where the buried ones were probably young men equipped with rich grave accessories. Indubitably they belong to the one of the oldest, perhaps even founding burials at the cemetery at Sowinki. Both graves were created in the times of the so called first Piasts' Monar-

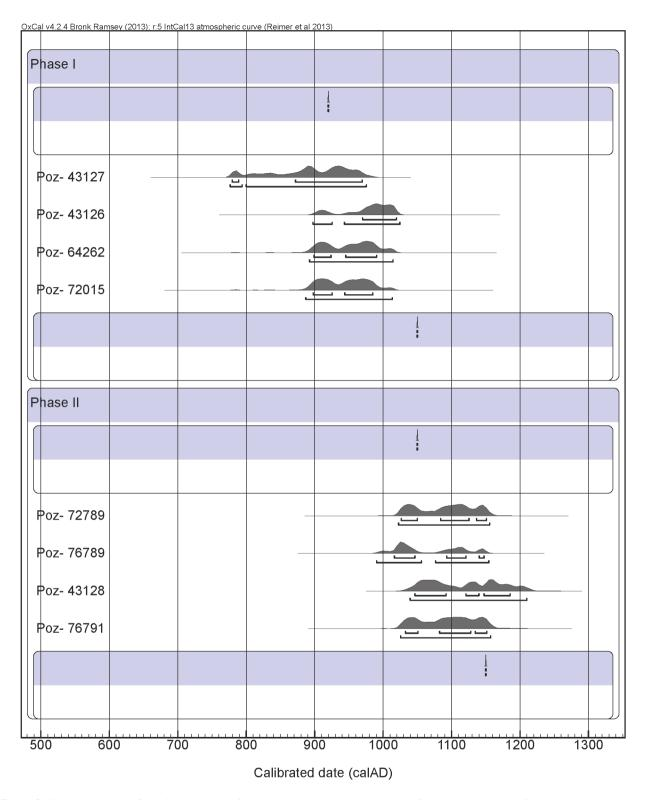


Fig. 6. Calibration in graphical form; the boundaries of phases were determined on the basis of relative chronology, radiocarbon measurements and the dating of coins (Krzyszowski, 1995, 1997; Krzyszowski and Suchodolski, in press).

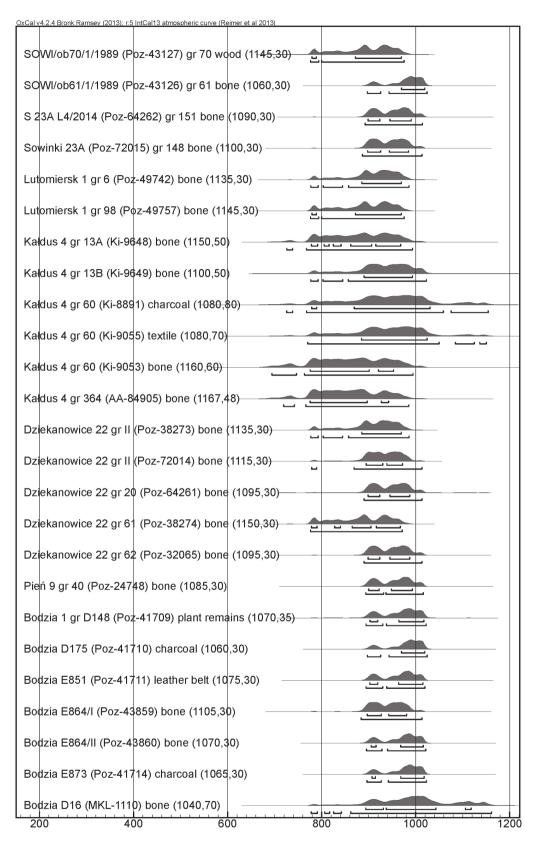


Fig. 7. Comparison of radiocarbon dates obtained for selected graves form older phases of early medieval cemeteries in the Polish lands (Sowinki site 23A, Pień site 9, Bodzia site 1, Dziekanowice site 22, Kałdus site 4, Lutomiersk site 1). Poz — laboratory number of samples dated by ¹⁴C in Poznań (Poland); Ki — Kiev (Ukraine); AA — Arizona (USA); MKL — Laboratorium Datowań Bezwzględnych at Cianowice near Kraków (Poland); (after references to each archaeological site, cited in the text).

chy, most probably during the reign of Bolesław Chrobry or even Mieszko I, which were the times of the intensive Christianisation, forming of grand social differentiation and development of the early-state structures in the Polish lands. The dates received from the radiocarbon measurements confirmed the previous findings in that scope, based upon traditional analysis of the archaeological materials, including coins (Krzyszowski, 1992, 1995, 1997, 2014; Krzyszowski i Suchodolski, in press). The cemetery at Sowinki with well-documented oldest chamber burials is compatible with (and vet probably the oldest of) other early-medieval cemeteries. Elite chamber graves with Rus-Scandinavian elements in their equipment have been documented also in: Kałdus on the Chełmno lands, Pień, Bodzia and Ciepło on the Kuyavian-Pomeranian lands as well as in Dziekanowice in Greater Poland. The above mentioned burials from Sowinki refer to a greater idea of so called chamber graves recorded in early medieval burial rites in Central and Eastern Europe and in Scandinavia, mostly in Sweden and Denmark (Janowski, 2015). Such graves were reserved for the members of contemporary elites, including people involved in trans-regional trade. The cemetery at Sowinki is one of the burial grounds, which possibly served as a resting place for representatives of the people of Scandinavian origin who settled in the Piasts' state with the consent of the local authority.

ACKNOWLEDGEMENTS

We gratefully thank Jerzy Kozak from Anthropology Institute of Adam Mickiewicz University for anthropological research. We would like to thank Anna Lityńska-Zając from the Institute of Archaeology and Ethnology of Polish Academy of Sciences in Kraków for indentyfication of wood fragment from wooden boxes to hold the balance scales with weights. We would also like to express our appreciation to Agata Drejer-Kowalska for English corrections.

The research was funded by the MNiSW grant no N N307 059437 and Iuventus Plus IP2010 027870.

REFERENCES

- Ambrose SH, 1990. Preparation and characterization of Bone and Tooth Collagen for Isotopic Analysis. *Journal of Archaeological Science* 17: 431–451, ISSN: 0305–4403, DOI 10.1016/0305-4403(90)90007-R.
- Arslanov KhA and Svezhentsev YuS, 1993. An improved method for radiocarbon dating fossil bones. *Radiocarbon* 35(3): 387–391.
- Błaszczyk D and Stępniewska D (eds.), 2016. Pochówki w grobach komorowych na ziemiach polskich w okresie wczesnego średniowiecza. (The early medieval chamber-grave burials in the Polish lands). IA UW, Warszawa, pp. 175, ISBN 978-83-61376-42-2. (in Polish).
- Bojarski J, Chudziak W, Kozłowski T and Reitsema L, 2016. Wczesnośredniowieczne groby komorowe z ziemi chełmińskiej. The early medieval chamber graves from Chełmno land. In: D. Błaszczyk, D. Stępniewska (ed.). Pochówki w grobach komorowych na ziemiach polskich w okresie wczesnego średniowiecza. The early

- medieval chamber-grave burials in the Polish lands. Warszawa: 102–121 (in Polish).
- Bojarski J, Chudziak W, Drozd A, Koperkiewicz A, Kozłowski T and Stawska V, 2010. In: W. Chudziak (ed.) Wczesnośredniowieczne cmentarzysko szkieletowe w Kałdusie (stanowisko 4). The early medieval skeletal cemetery in Kałdus (site 4). Mons Sancti Laurenti 5. Toruń, ISBN 978–83–231–2495–5 (in Polish).
- Brock F, Higham T, Ditchfield P, Ramsey CB, 2010. Current pretreatment methods for AMS radiocarbon dating at the Oxford Radiocarbon Accelerator Init (ORAU). *Radiocarbon* 52(1): 103–112.
- Bronk Ramsey C, Scott M and van der Plicht H, 2013. Calibration for Archaeological and Environmental Terrestrial Samples in the Time Range 26–50 ka cal BP. *Radiocarbon* 55(4): 2021–2027.
- Brown TA, Nelson DE, Vogel JS and Southon JR, 1988. Improved collagen extraction method by modified Longin method. *Radio-carbon* 30(2): 171–177.
- Buko A and Kara M, 2014. Chronology of the Cemetery. In: A. Buko (ed.), Bodzia. A Late Viking-Age Elite Cemetery in Central Poland, Leiden â Boston (wyd. Brill):427–436.
- Buko A, Kara M, Douglas Price T, Duczko W, Frei KM, Sobkowiak-Tabaka I, 2013. A unique medieval cemetery from the 10th/11th century with chamber-like graves from Bodzia (Central Poland). *Archäologisches Korrespodenzblatt*, Jg 43, H. 3:423–442.
- Drozd A, Janowski A and Poliński D, 2009. Wczesnośredniowieczne groby komorowe na cmentarzysku w Pniu koło Bydgoszczy (badania 2005–2007). The early medieval chamber graves from the cemetery at Pień near Bydgoszcz (research 2005–2007). In: Acta Archaeologica Pomoranica III, part 1. Od epoki kamienia do okresu wczesnośredniowiecznego. From the Stone Age to the Early Medieval Period. Szczecin: 351–366.
- Grygiel R, 2014. Cmentarzysko wareskich drużynników w Lutomiersku. A cemetery of Varangian soldiers in Lutomiersk (Annex no. 2). In: R. Grygiel, T. Jurek (ed.), Początki Łęczycy, t. 2 Archeologia o początkach Łęczycy. The beginnings of Łęczyca, v. 2 Archaeology about the beginnings of Łęczyca. Łódź, 679–751, ISBN 978–83–61293–17–0 (in Polish).
- Janowski A, 2011a. Early medieval chamber graves on the south coast of the Baltic Sea. In: F. Biermann, T. Kersting, A. Klammt (red.), Der Wandel um 1000. Beiträge der Sektion zur slawischen Frühgeschichte der 18. Jahrestagung des Mittel- und Ostdeutschen Verbandes für Altertumsforschung in Greifswald, 23. bis 27. März 2009. Beiträge zur Ur- und Frühgeschichte Mitteleuropas 60: 257–267
- Janowski A, 2011b. "Jeśli umrze ktoś znaczny z nich, kopia dlań grób podobny do obszernego domu..". Kilka uwag o tzw. grobach komorowych na terenie Europy Środkowej i Wschodniej. "If someone great of them dies, they dig a grave similar to a large house..." Some remarks about so called chamber graves in Central and Eastern Europe. In: S. Cygan, M. Glinianowicz, P. N. Kotowicz (ed.), In Silvis, Campis ... et Urbe. Średniowieczny obrządek pogrzebowy na pograniczu polsko-ruskim. Medieval burial practices in the Polish-Rus borderland. Rzeszów-Sanok: 385–402.
- Janowski A, 2013. Are the chamber graves from Pień really Scandinavian? W: B. Stanisławski, S. Moździoch, P. Wiszewski (ed.), Scandinavian Culture in Medieval Poland. Wrocław, 395–409, ISBN 978–83–63760–04–5.
- Janowski A, 2015. Groby komorowe w Europie Środkowo-Wschodniej. Problemy wybrane. Chamber graves in Central-Eastern Europe. Selected problems. Szczecin, ISBN 978-83-63760-56-4 (in Polish).
- Kara M, 2013. Wybrane groby z uzbrojeniem z cmentarzyska w Bodzi pod Włocławkiem przyczynek do studiów nad obecnością "wikingów" w państwie pierwszych Piastów. Selected graves with weapons from the cemetery at Bodzia near Włocławek a contribution to the study into the presence of "Vikings" in the First Piast's state. W: T. Sawicki (ed.) Studia nad dawną Polską 3. Studies on the past Poland 3. Gniezno, 117–132 (in Polish).
- Krzyszowski A, 1992. Wstępne wyniki badań archeologicznych na wczesnośredniowiecznym cmentarzysku szkieletowym z X/XI XI wieku w miejscowości Sowinki, gm. Mosina, woj. poznańskie, stanowisko 23A. Preliminary results of archaeological research

- carried out at the early medieval skeletal cemetery from 10/11th-11th cent. at Sowinki, Mosina commune, Greater Poland province, site 23A, *Greater Poland Archaeological Reports*, v. 1. *Wielkopolskie Sprawozdania Archeologiczne* 1: 83–102, I SBN 83–901011–0-6 (in Polish).
- Krzyszowski A, 1995. Ein reiches Gräberfeld aus dem 10./11.Jh. in Sowinki bei Poznań. Richly equipped 10/11th c. burials from Sowinki near Poznań. Slavia Antiqua, t. 36:49–72, ISSN 0080–9993 (in German).
- Krzyszowski A, 1997. Frühmittelalterliches Grab eines Kaufmannes aus Sowinki bei Poznań in Grosspolen. An early medieval merchant's grave from Sowinki near Poznań. Germania 75/2: 639–671 (in German).
- Krzyszowski A, 2014. Naczynia ceramiczne i wiaderka klepkowe z wczesnopiastowskiego cmentarzyska w Sowinkach k/Poznania. Pottery vessels and stave buckets from the early medieval cemetery at Sowinki near Poznań. Acta Archaeologica Lodziensia, t. 60:137–158, ISSN 0065–0986 (in Polish).
- Krzyszowski A and Błaszczyk D, 2016. Datowanie radiowęglowe grobów komorowych z wczesnośredniowiecznego cmentarzyska w Sowinkach (stan. 23A) w Wielkopolsce. Folia Praehistorica Posnaniensia t. 21. Radiocarbon dating of chamber graves from the early medieval cemetery at Sowinki (site 23A) in Greater Poland.
- Krzyszowski A and Suchodolski S, in press. Monety i przybory kupieckie z wczesnośredniowiecznego cmentarzyska w miejscowości Sowinki w woj. wielkopolskim, Wiadomości Numizmatyczne. Coins and merchant equipment from the early medieval cemetery at Sowinki in Greater Poland. Numismatic News.
- Longin R, 1971. New method of collagen extraction for radiocarbon dating. *Nature* 230(5291): 241–242, DOI 10.1038/230241a.
- Müller-Wille M, 2015. The cemetery at Bodzia in a broader European context. W: Buko A. (red.), *Bodzia. A Late Viking-Age Elite Cemetery in Central Poland*. Leiden-Boston: Brill; 479–510.
- Piotrowska N and Goslar T, 2002. Preparation of bone samples in the Gliwice Radiocarbon Laboratory for AMS radiocarbon dating. *IsoIsotopes in Environmental and Health Studies* 38(4): 267–275, DOI 10.1080/10256010208033272.
- Poznan Radiocarbon Laboratory, 2016. www.radiocarbon.pl
- Ratajczyk Z, 2013. The cemetery in Ciepłe current research results. W: B. Stanisławski, S. Moździoch, P. Wiszewski (ed.), Scandinavian Culture in Miedieval Poland. Wrocław, 323–351, ISBN 978–83–63760-04-5.

- Reimer PJ, Bard E, Bayliss A, Beck JW, Blackwell PG, Bronk Ramsey C, Grootes PM, Guilderson TP, Haflidason H, Hajdas I, HattŽ C, Heaton TJ, Hoffmann DL, Hogg AG, Hughen KA, Kaiser KF, Kromer B, Manning SW, Niu M, Reimer RW, Richards DA, Scott EM, Southon JR, Staff RA, Turney CSM, van der Plicht J, 2013. IntCall3 and Marinel3 Radiocarbon Age Calibration Curves 0–50,000 Years cal BP. Radiocarbon 55(4): 1975–1997.
- Sikora J, 2013. O interpretacji etnicznej wczesnośredniowiecznych pochówków elitarnych. Skandynawowie w państwie pierwszych Piastów i na Pomorzu? About ethnic interpretation of early medieval elite burials. Scandinavians in the first Piasts' state and in Pomerania? Slavia Antiqua 44: 61–96.
- Sikora J, 2015. Początki inhumacji w Polsce pierwszych Piastów. Jak wczesne? W:Funeralia Lednickie Spotkanie 17. Cmentarzyskarelacje społeczne i miedzykulturowe. The beginnings of inhumation in the first Piasts' Poland. How early? In: Funeralia Lednickie 17, Cemeteries social and intercultural relations. W. Dzieduszycki, J. Wrzesiński (ed.): 151–164 (in Polish).
- Stafford TW, Hull AJT, Brendell K, Duhamel RC and Donahue D, 1987. Study of bone radiocarbon dating at the University of Arizona NSF Accelerator facility for radioisotope analysis. *Radiocarbon* 29(1): 24–44.
- van Klinken GJ, 1999. Bone collagen quality indicators for palaeodietary and radiocarbon measurements. *Journal of Archaeological Sciences* 26(6): 687–95, ISSN: 0305–4403, DOI 10.1006/jasc.1998.0385.
- Wrzesiński J, 2010. Kto wierzy w Odyna? Czyli zagadkowe groby w państwie Piastów. W: M. Bogacki, M. Franz, Z. Pilarczyk (red.), Religia ludów Morza Bałtyckiego. Stosunki polsko-duńskie w dziejach. Who believes in Odyn? Mysterious graves in the Piasts' state. In: M. Bogacki, M. Franz, Z. Pilarczyk (ed.), Religion of the Baltic Sea peoples. Danish-Polish relations in history. Toruń, 58–76 (in Polish).
- Wrzesińska A and Wrzesiński J, 2016. Groby komorowe z Dziekanowic, gm. Łubowo, woj. wielkopolskie. W: D. Błaszczyk, D. Stępniewska (red.), *Pochówki w grobach komorowych na ziemiach polskich w okresie wczesnego średniowiecza*. Chamber graves from Dziekanowice, Łubowo commune, Greater Poland province. In D. Błaszczyk, D. Stępniewska (ed.), The early medieval chamber graves in the Polish lands. Warszawa: 80–89.